10.—Information on Western Australian earthquakes 1849-1960

by I. B. Everingham¹ and L. Tilbury²

Manuscript received 20 June, 1972; accepted 18 July, 1972.

Abstract

To complement previously published data on the seismicity of Western Australia, earthquake data for the period 1849-1900 are summarised, and those for the period 1900-1960 reassessed.

The first known earthquake report in Western Australia was during 1849 when Perth was noticeably shaken.

The Geraldton, Barrow Range, and Roebourne regions have a history of seismic activity prior to 1900 although little activity has occurred in these areas since then. Of particular interest is an 1885 earthquake located off-shore near Geraldton which generated a minor tsunami thereby suggesting a magnitude of 6.5 or more.

Epicentres and magnitudes (ML) are estimated for sixteen earthquakes during the period 1900-1960. All but one of these were in the South-west Seismic Zone, to the cast of Perth, where activity appears to have increased markedly since about 1940.

A body wave magnitude of 7.1 is determined for the 1941 Mecberrie earthquake. This determination tends to confirm macroseismic evidence that this event is the largest known earthquake to have occurred in Australia to date, and that the depth of focus is greater than normal for continental earthquakes.

Introduction

A description of the seismicity of Western Australia (Everingham, 1968a) revealed an inadequate knowledge of earthquakes which occurred in the period prior to October 1959 when the Mundaring Geophysical Observatory commenced seismological recordings with modern instruments. Prior to this the details of only one earthquake in Western Australia (at Meeberrie in 1941) were known, whereas subsequently over two hundred were located for the relatively short period October 1959-June 1965. No details of seismicity prior to 1900 were given in Everingham's report.

In order to improve knowledge of earlier events further investigations were carried out. with the result that additional information was found to be available from three main sources. These were (a) newspaper and Meteorological Bureau reports of events which happened prior to 1900; (b) seismograms of the Milne Shaw seismograph operating at the Perth Observatory (station PER) during the period 1923-1960; and (c) intensity data contained in the Perth Observatory files covering the period 1923-1960.

¹ Bureau of Mineral Resources, Geophysical Observatory P.O. Box 323, Port Moresby, P.N.G.

² Bureau of Mineral Resources P.O. Box 378, Canberra City. A.C.T. 2601.

Data for the period prior to 1900

The earliest known reference to Western Australian seismicity is a legend to be found in a book of aboriginal legends named "An Attempt to Eat the Moon", by Deborah Muller-Murphy (1958). The legends pertain to the area in the vicinity of Busselton and the onc of interest hcre, entitled "The Great Shaking", gives a vivid description of earthquake (and perhaps volcanic and weather) effects which were accompanied by changes in the topography and sea level. The existence of the legend suggests that a major carthquake which occurred unknown centuries ago was destructive enough to make a lasting impression on the local population.

The only list of data on earthquakes that occurred before 1900 appears to be that published by the Commonwealth Bureau of Meteorology (1929). Their volume gives very brief descriptions of earthquake reports during 1849-1927, those for the 1900-1927 events being much the same as descriptions extracted from Perth Observatory files by Everingham (1968a). The first known map of carthquake reports in Western Australia also appear here. Although the first earthquake listed took place in 1849, the Bureau pointed out that the information was accumulated regularly only after 1878 so that further reports of 1829-1878 tremors may be discovered in the future.

Newspapers were searched for references to events listed by the Bureau of Meteorology, and extracts from these references are listed in the Appendix. Where a newspaper report of a listed earthquake could not be discovered, the details given by the Bureau of Meteorology were used.

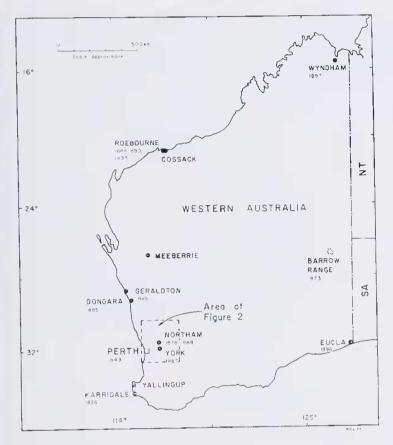
Descriptions of three events not listed by the Bureau of Meteorology are also given in the Appendix; of particular interest is the description contained in a log of Ernest Giles' inland exploration journey of 1873.

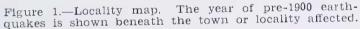
For this study no attempt was made to search for earthquake reports in every newspaper published before 1900. To locate reports in this manner would be extremely timeconsuming and probably inefficient because of the difficulty in reading the archival microfilm copies of the newspapers and because of the haphazard way in which reports were included in these newspapers. Even when the dates of events were known, the authors often found it difficult to locate the reports in the newspapers.

The earthquake which caused the highest felt intensities (probably Modified Mercalli (MM)

Journal of the Royal Society of Western Australia, Vol. 55, Part 3, November, 1972.

6 or 7) prior to 1900 were at Barrow Range (1873) and Geraldton (1885). A one metre drop in sea level reported to have been associated with the Geraldton event is a typical tsunami effect caused by submarine land-sliding or faulting and indicates an off-shore epicentre for the earthquake. A shallow earthquake with a magnitude (MS) of at least 6.5 would probably be required to cause such a sea-wave (Iida, 1963).





Assuming a magnitude of 7.0 or less, the felt intensities suggest an epicentre within about 100 km distance from Geraldton.

With the exception of the Table Mountain event of 1885 (position unknown) localities of these earthquake reports listed in the Appendix are plotted on Figure 1.

Data for the period 1900-1922

All but a few years of the Perth Observator seismograms for the period 1904-1922 when the Milne seismograph was in operation, could not be located. However this type of recording, extremely crude by modern standards, would have been of little use for the study of the relatively small magnitude earthquakes which occurred during that period. Also, the population was sparse, newspaper descriptions and filed reports from the public pertaining to tremors were sketchy and consequently it was not possible to improve the data tabulated by Everingham (1968a) in his Table 5.

In view of the occurrences of the major earthquake with surface faulting near Meckering on 14th October, 1968, it is interesting to find that the first known reports of earth tremors in the vicinity of the fault plane were in 1911 and 1916 and that otherwise, prior to the fortnight before the major event, no further significant activity was noted there.

Data for the period 1923-1960

Intensity data used for the location of epicentres

Because of the experience gained in recent years, it was possible to determine epicentres of most of the Western Australian earthquakes recorded on the improved Milne-Shaw seismograph by scrutinizing the Perth Observatory

Table 1South Western Australian earthquakes recorded at
Perth Observatory 1923-1960.

	Year	Date	Approx. Origin Time G.M.T.	Place	 Lat´8	Long E	Magnitude	
							M1.*	МL
$\begin{array}{c} 1940\\ 1946\\ 1946\\ 1949\\ 1952\\ 1952\\ 1955\\ 1955\\ 1955\\ 1955\\ 1955\\ 1955\\ 1955\\ 1956\\ 1956\\ 1956\\ 1956\\ 1956\end{array}$		Dec 18 Apr 19 Sep 17 May 02 May 07 Mar 11 Nov 27 Apr 29 Apr 29 Ang 29 Ang 30 Aug 30 Aug 30 Feb 24 Apr 05 Mar 20	$\begin{array}{c} 2145\\ 2113\\ 1512\\ 1000\\ 4709\\ 0609\\ 0836\\ 0914\\ 1949\\ 0609\\ 1352\\ 1.407\\ 1656\\ 0627\\ 2313\\ 0303 \end{array}$	Beverley-Brookton West of Yallingup Pingelly Yericoin Bolgart Talbot Brook Yericoin Yericoin Gabalong	$\begin{array}{c} 32 \cdot 2 \\ (33 \cdot 5) \\ (32 \cdot 5) \\ 30 \cdot 9 \\ 31 \cdot 3 \\ (32 \cdot 0) \\ 31 \cdot 3 \\ (32 \cdot 0) \\ 30 \cdot 9 \\ 30 \cdot 9 \\ 30 \cdot 9 \\ 30 \cdot 7 \\ (30 \cdot 9) \\ (30 \cdot 9) \\ (30 \cdot 9) \\ 32 \cdot 3 \end{array}$	$\begin{array}{c} 117\cdot 2\\ (114\cdot 5)\\ (116\cdot 9)\\ 116\cdot 4\\ 116\cdot 4\\ 116\cdot 4\\ 116\cdot 5\\ (116\cdot 7)\\ 116\cdot 4\\ (116\cdot 4)\\ (116\cdot 4)\\ (116\cdot 4)\\ 117\cdot 2\end{array}$	$(4 \cdot 6)$ (5 · 1) (5 · 2)	$\begin{array}{c} 4 \cdot 275 \\ 5 \cdot 54 \\ 5 \cdot 145 \\ 45 \cdot 145 \\ 84 \cdot 658 \\ 44 \cdot 55 \\ 55 \\$

NOTES: ML relative determinations from max, trace amplitude NS Milne-Shaw recording at PER. ML* magnitude estimated from intensity data, $32\cdot 2$ accuracy $\pm 0\cdot 25$.

(33.5) accuracy ± 0.25 .

Journal of the Royal Society of Western Australia, Vol. 55, Part 3, November, 1972.

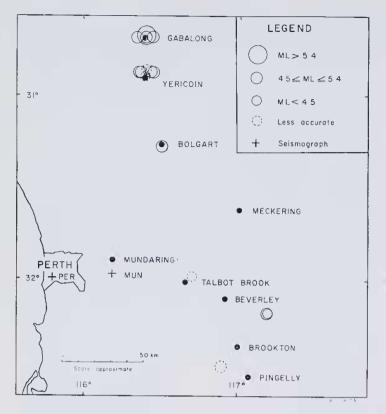


Figure 2.—Earthquakes in the active zone to the east of Perth recorded by the Perth Observatory Milne-Shaw seismograph, 1923-1960.

files of earthquake reports and newspaper cuttings. For example, Carrigy and Main, of the University of Western Australa, sent out a number of intensity questionnaires for earthquakes which occurred at Bolgart (1952), Yericoin (1955) and Gabalong (1955) (see Figure 2). and replics to these clearly indicated the epicentral regions; in other examples the similarity of reports with those from areas which have been active since 1960 gave a good lead to the epicentral position, Moreover, it was possible to use the S-P time on the Milne-Shaw seismograms converted to cpicentral distance (using recently determined travel-times), to roughly confirm the distance from Perth to the epicentres determined from the felt reports.

Fortunately many epicentres could be determined fairly accurately because: (a) most of the events recorded at Perth were large enough to be felt clearly; (b) the focal depths of local events are generally very shallow so that maximum intensities are felt in very localised areas close to the epicentres; and (c) reports of frequent loud explosive sounds caused by aftershocks and foreshocks are commonly made from areas within a few kilometres of the main shock.

In some instances the Perth Observatory wrongly reported that a local felt earthquake was recorded on the seismogram, e.g. a distant event recorded at the time a local tremor was felt at Albany on 2 February, 1937, was assumed to have caused the shaking of that town. In other instances recordings were weak or undecipherable and did not provide any additional information. The epicentres are listed in Table 1. Except for the 1946 event to the west of Yallingup all events were in the South-west Seismic Zone (the known NNW-SSE trending zone of activity, about 60 km east of Perth described by Everingham, 1968a) and the positions of these epicentres are shown in Figure 2.

Magnitude determinations

Magnitudes were estimated in two ways: (a) approximately from intensity information discussed above; and (b) from the Milne-Shaw seismograms, assuming a nominal magnification of 250.

Where there was sufficient information, the felt intensities for a given earthquake were compared with those experienced in recent earthquakes of known magnitudes, and for which isoseismal maps have been drawn (see Everingham and Parkes, 1971). Four magnitudes estimated in this manner are included in Table 1 under the heading ML^{*}.

Because the periods of ground motions could not be measured on the Milne-Shaw recordings. the trace amplitudes could not be converted to standard Wood-Anderson amplitudes for determination of local magnitude values. However, using the maximum trace amplitudes registered on the Perth Milnc-Shaw seismogram and the nomogram of Gutenberg and Richter (1942), relative local magnitudes (ML) of eighteen events were dctcrmined. The level of these magnitudes was then adjusted so that the mean value of the four determinations from isoseismals equalled the mean value of the relevant four dcterminations using the Milne-Shaw records. Results are listed in Table 1. Magnitude values are probably accurate to 0.5 units.

Table 2

Meeberrie (1941) earthquake Determinations.

Magnitude determined from	Magni- tude (M8)	Assumed focal depth (km)	Remarks and reference
surface waves	$6 \cdot 8$	shallow	Gutenberg and Richter (1954). Depth factor not included in magnitude formula,
isoseismals	(6·9*)	30	Bolt's (1959) depth, *Magnitude determined by Everingham and Parkes (1971).
isoseismals	$(\overline{\imath}\cdot\overline{\imath}^*)$	60	(Intenberg and Richter's (1954) depth. Also approximate depth indicated by macro- seismic data (Everingham and Parkes, 1971).
body waves	7 · 3	shallow	Depth not critical. Body wave magnitude (mB) mB (MUN) + 0·1 where mB (MUN) is determined using Evering- ham's (1968b) curve B for attenuation function. Con- verted to MS via mB = $2\cdot5$ + $0\cdot63$ MS.

Journal of the Royal Society of Western Australia, Vol. 55, Part 3, November, 1972.

It is suggested by Everingham and Parkes (1971) that the 1941 Meeberrie earthquake surface wave magnitude (MS=6.8) given by Gutenberg and Richter (1954) is too low because the earthquake focal dcpth was probably in the vicinity of the maximum depth (50 km) for which the method of surface wave magnitude determination is applicable. To throw further light on this suggestion, a body wave magnitude was determined from the Perth Observatory seismogram using the currently standard cmpirical method employed by the Mundaring Geophysical Observatory (Everingham, 1968b). Table 2 lists the result along with other magnitude determinations for the earthquake.

The body wave magnitude, admittedly not very accurate because of its derivation from the Milne-Shaw recording, docs tend to confirm that the magnitude determined from surface waves is too low. It is considered that in view of the evidence given in Table 2 a magnitude (MS) of 7.2 and Gutenberg and Richter's (1954) focal depth of 60 km should be adopted for the Meeberrie earthquake.

The 1941 Meeberrie event is apparently the deepest and largest known to have occurred in the Australian continent since instrumental recordings commenced in the early 1900's. The 1968 earthquake at Meckering with MS 6.8 is the second largest to have occurred in Australia.

It is unfortunate that for the one event (3 October 1959) which was recorded at both Mundaring and Perth Observatories before the Milne-Shaw seismograph at Perth was closed down, the recording from Perth was spoilt by traffic noise and a direct comparison of magnitudes determined from each instrument could not be made.

Conclusions

Pre-1900 newspaper reports of pronounced earthquakes at Geraldton (1885), Barrow Range (1873), and Roebourne (1888-1893) are interesting because there has been practically no evidence of activity in these regions since 1900. The areas should be considered as 'active' areas in earthquake risk analysis.

The 1849 report of shaking in Perth is the carliest known report of a tremor, and in Perth the intensity (MM5?) experienced then was probably not exceeded until 1968, when the Meckering earthquake caused intensities of up to MM6.

As a result of carcful inspection of seismic records, newspaper cuttings and Perth Observatory files for the period 1900-1960, epicentres and magnitudes of 16 minor earthquakes in the South-west Seismic Zone were determined with reasonable accuracy; also a body-wave magnitude was obtained for the 1941 Meeberrie

earthquake. This earthquake, with magnitude M 7.2, is the largest one to have occurred in Australia since about 1900.

Within the South-west Seismic Zone, most of the centres listed in Table 1 which were seismically active during the period 1923-1960 have also been active since then (Everingham, 1968a). Tremors in the area have been noted relatively frequently since 1878, but they have become more frequent since 1940. The Perth seismograms prove that carthquakes with magnitudes (ML) of 4.5 or greater could not have occurred in the zone during the period 1923-1939, and the observed effects suggest that none occurred during 1900-1922. However, during the period from 1940 to the end of 1967, 12 earthquakes with ML 4.5 or more had occurred in the area and during 1968-1970 there were a further six.

Aeknowledgements

The authors' attentions were drawn to the reports of the 1873 earthquake in Giles' diary by Dr. J. Daniel and to the Burcau of Mcteorology (1939) publication by Mr. D. Walker. Their assistance and the services of the archival section of the Library Board of Wcstern Australia are gratefully acknowledged. This work is published with the approval of the Director of the Bureau of Mineral Resources.

References

- Bolt, B. A. (1959).—Seismic travel-times in Australia. J. Proc. R. Soc. N.S.W. 91: 64-72.
- Buller-Murphy, D. (1953).—"An attempt to eat the moon". Griffin Press, Adelaide.
- Commonwealth Bureau of Meteorology (1929).—"Results of rainfall observations made in Western Australia (for all years of record up to 1927)". Government Printer. Melbourne.
- Everingham, 1. B. (1968a).—Seismicity of Western Australia. Bur. Min. Resour, Aust. Rep. 132.
- Everingham, I. B. (1968b).—Mundaring Geophysical Observatory annual report, 1966. Bur. Min. Resour. Aust. Rec, 1968: 97 (unpubl.).
- Everingham. I. B., and Gregson, P. J. (1969).—Meckering earthquake intensities and notes on earthquake risk in Western Australia. Proceedings of the Institution of Engineers. Australia and the Australian Institute of Physics, Earthquake Engineering Symposium, Melbourne, October, 1969.
- Everingham, I. B. and Parkes, A. (1971).—Intensity data for earthquakes at Landor (17th June, 1969) and Callngiri (10th March, 1970) and their relationship to previous Western Australian observations. Bur. Min. Resour. Aust. Rec. 1971: 40 (unpubl.).
- Gutenberg, B., and Richter, C. F. (1942).—Earthquake magnitude intensity, energy and acceleration. Bull. seism. Soc. Amer. 32: 163-191.
- Gutenberg. B., and Richter, C. F. (1954).—Seismieity of the earth and associated phenomena. 2nd Ed. Princeton N. J., Princeton University Press.
- lida, K. (1963).—Magnitude, energy, and generation mechanism of tsunamis and a catalogue of earthquakes associated with tsunamis. International Union of Geodesy and Geophysics Monograph 24: 7.

Journal of the Royal Society of Western Australia. Vol. 55, Part 3, November, 1972.

Appendix: Earthquake Felt Reports, 1849-1900

1849 August 4, Perth

Inquirer, 8 August 1849:

On Saturday last, about a quarter past four o'clock a.m., several of the inhabitants of Perth were awakened by what they conceived to be a slight shock of an earthquake; it was momentary, but quite sufficient to make the glasses ring, and to shake the articles of furniture in the rooms, such as the bedsteads etc. The same phenomenon was observed at Fremantle and Guildford. This is the first time such an occurrence has been noticed in Western Australia, which bears no trace of having been recently a volcanic country, and is not therefore liable to those disturbances of the earth's surface felt in existing volcanic regions. If this were a slight shock, it will most probably be found to be nearly simultaneous with one of greater severity that has happened elsewhere, some great distance away, of which it was a prolongation and perhaps the terminative effect. We cannot hear that any damage was effected. or indeed that any trace of its visit has been left to substantiate the fact of a shock having occurred. The weather at the time was perfectly calm, although there were several heavy showers during the night, and some thunder and lightning'.

Perth Gazette, 10 August 1849:

'Early on the morning of Saturday last, shortly after four o'clock several persons in Perth, Fremantle and Guildford were aroused from their slumbers by what is supposed to have been a slight shock of an earthquake, but whatever nature the mysterious visitant was of, a motion of the earth was very perceptible, and sufficiently strong to shake the houses and the articles of furniture in them, particularly the bedsteads, which appear to have been special articles of visitation, causing some of the occupants to quit them in haste; report says that one gentleman looked under his bed to see if the earthquakc was there, and that another peeped out of his window to see which way it was going'.

1873 December 15, Barrow Range Giles's Diary, Vol. 1. Ch. V. pp. 240-242;

'I was in a state of bewilderment at the thought of the water having so quickly disappeared, and I was wondering where I should have to retreat to next, as it appeared that in a day or two there would literally be no water at all. I felt ill again from my morning's walk, and lay down in the 110° of shade, afforded by the bough gunyah which Gibson had formerly made.

I had scarcely settled myself on my rug when a most pronounced shock of earthquake occurred, the volcanic wave, which caused a sound like thunder, passing along from west to east right under us, shook the ground and the gunyah so violently as to make me jump as though nothing was the matter with me. As the wave passed on, we heard up in the glen to the east of us, great concussions, and the sounds of smashing and falling rocks hurled from their native eminences rumbling and crashing into the glen below. The atmosphere was very still today, and the sky clear except to the deceitful west.

Gibson is still so ill that we did not move the camp. I was in a great state of anxiety about the water supply, and Tietkens and I walked first after the horses, and then took them up to the glen, where I was enchanted to behold the stream again in full flow, and the sheets of surface water as large and as fine as when we first saw them. I was puzzled at this singular circumstance, and concluded that the earthquake had shaken the foundations of hills, and thus forced the water up; but from whatsoever cause it proceeded, I was exceedingly glad to see it. Today was much cooler than yesterday. At three P.M., the same time of day, we had another shock of earthquake similar to that of yesterday, only that the volcanic wave passed along a little northerly of the camp, and the sounds of breaking and falling rocks came over the hills to the north-east of us.

Gibson was better on the 17th, and we moved the camp up into the glen where the surface water existed. We pitched our encampment upon a small piece of rising ground, where there was a fine little pool of water in the creek bed, partly formed of rocks. over which the purling streamlet fell, forming a most agreeable little basin for a bath'.

1873 December 23, Barrow Range

Giles's Diary. Vol 1. Ch. VI, p. 247:

'... rocks above us so that he and Jimmy had need to defend themselves with firearms. Our bough-house was a great protection to them, and it appeared also that these wretches had hunted all the horses away from their feeding ground, and they had not been seen for three days, and not having come up to the water all the time we were away. At four P.M., we had our afternoon earthquake, and Gibson said the shock had occurred twice during our absence'.

1873 March 17, Northam

'A slight earthquake shock was felt here and for a few miles north of the town at 4 p.m.'

1885 January 5. Geraldton

Morning Herald, 7 January 1885:

'I have to report that a slight shock of earthquake occurred here last night, somewhere about 10 o'clock. The ground was sensibly shaken and all the windows and doors of our houses by their rattling, slamming and shaking indicated that an earthquake was occurring. The sensation produced resembled very much that which is occasioned by the rattling of the wheels of a vehicle or the still more rumbling noise of a succession of railway carriages in motion'.

Victoria Express, 7 January 1885:

'About five and twenty minutes past ten on Monday evening the inhabitants of Geraldton were startled—many from their slumbers—by a severe shock of earthquake. The shock appeared to travel from a north-easterly direction and was preceded by a peculiar subterranean murmur lasting some seconds. This was followed by a tremor of the earth, which shook buildings and their contents in a most alarming manner. The shock from its first premonitory murmur to its complete subsidence must have lasted fully twenty seconds; and was of exceptional severity. Walls rocked, easements and the contents of rooms rattled loudly, and a gentleman informs us that his bird was thrown off its perch. It aroused almost everybody in the town and for a time eaused considerable consternation. There was no electrical disturbances in the air, the night being clear, calm and chilly for the time of year. Shortly after the shock the sea subsided fully three feet in a quarter of an hour, but there was no subsequent rush of the tide, the water rising gradually. According to the eable news we publish in another column the earth appears to have been in a state of great disturbance during the past few days in Europe, and we anticipate receiving further intelligence of a very heavy earthquake in some parts of the world not very remote from ourselves.

Further particulars are to hand concerning the shock, and we learn from one of the men in charge at Point Moore Lighthouse that the shock was so severely felt there that he was almost thrown off his feet. Mr. du Boulay informs us that the shock was also felt with much severity at his residence at Woorrie. A correspondent at Northampton telegraphs to us that the houses in the town were violently shaken and that a number of people were greatly frightened but no damage was done.

The shock does not appear to have been felt at the Gaseoyne as our Carnarvon correspondent reports nothing unusual has occurred here, and the weather is fine and considering the season moderately cool. Up to the time of going to press we had received no information from Perth as to whether the shock was felt there'.

West Australian, 7 January 1885:

'A severe shock of earthquake occurred here about half past ten o'clock last night, preceded by a strange subterranean rumbling, and lasting about ten seconds. Houses were violently shaken by the tremor and walls rocked, eausing much consternation. The sea, also, subsided about three feet in the course of a quarter of an hour, and then gradually returned to its ordinary level. The weather at the time was clear and the temperature cold'.

West Australian, 12 January 1885

'From Geraldton a correspondent writes:---"At about 10.45 p.m. on the 5th instant, we were all greatly astonished by an earthquake shock which lasted for fully 30 seconds. So

great was the alarm excited that one lady fainted, others shrieked, and many persons rushed into the streets in great consternation. I, with others, was in Hosken's Hotel at the time; the building was shaken from top to bottom, and I must confess I was really startled. while the amazement depicted upon the countenances of my companions was a sight to see. We hastened to the outer door whether persons rushed from all parts of the house to inquire the cause of the extraordinary vibration of the building. The shock seemed to come from a north easterly direction and some people declare that it was preceded by a rumbling noise. There is no dou'ot the shock has been generally felt in this district, and we may expect to hear of voleanic disturbances of some magnitude elsewhere".

1885 March 17, Table Mountain (Upper Gascoyne)

A slight but distinct earthquake shock oceurred at 7.40 p.m. A rumbling sound like distant thunder was audible for nearly 10 seconds.

1885 May 8, Geraldton, Dongara, Greenough West Australian, 11 May 1885;

'A very heavy shock of earthquake took place at six o'clock this morning and lasted fully three quarters of a minute, in the direction of East to West. Persons were thrown from one side of their bed to the other, houses rocked violently and the disturbance altogether was of an extraordinary and alarming kind. The weather was very overeast and threatening. It is reported from Greenough that the shock was very heavy there, displacing plaster at the police station. Giles of the eastern valley reports that his house rocked tremendously and was nearly thrown down'.

Morning Herald, 11 May. 1885:

'If we are destined to chronicle more of earthquakes in our colony similar in character and duration to the one just reported to have occurred at Dongara, our colony will be gaining for itself the reputation that New Zealand has for earthquakes. The last earthquake reported as having taken place at Dongara, on the 8th instant, is said to have been the most severe and alarming of any that have yet taken place in or about that locality'.

Victoria Express, 16 May, 1885:

'Mr. L. C. Burgess of Oakabella writes, "On Friday morning about 6 a shock of earthquake occurred travelling apparently from the S.S.E. I at first thought it was the cook coming in with my coffee the door being shaken as if by someone's hand. I was dressing at the time, and the sundries on my dressing table and wash stand rattled violently. Several persons on my station felt the shock".'

'Mr. Logue also writes in informing us that the shock of earthquake was felt with alarming distinctness and from all quarters we hear of its severity.

1887 April 24, York

A slight shock was experienced at York at 9.20 p.m. Residents stated that the buildings shook perceptibly. In Perth many people noticed a rumbling and trembling about the same time. The shock was also felt to the east.

1888 September, Cossack

An earthquake shock occurred.

1888 September 27, Northam

West Australia, 28 September 1888

Northam, 27 September. 'A slight but distinct shock of an earthquake was felt here on Tuesday about 2 p.m. accompanied by a loud report. Windows were distinctly heard to rattle and the vibration was apparent to many outlying farmers who confirm the report'.

1890 December 7, Cossack, Roebourne

West Australian, 9 December 1890:

'The shock of an earthquake was felt about half past two yesterday afternoon over Roebourne and Cossack. News has been received that it was also felt thirty miles to the eastward, and twenty miles to the westward. Most likely it was felt all over the district. The shaking lasted for half a minute, and was followed by a rumbling sound lasting for a minute. The sound increased to a loud roar, then died away again. It resembled the approach of a passing train, It woke several people who were sleeping at the time.

(The Colonial Secretary has received the following telegram from the weather observatory at Cossack. "Cossack, Dec. 8, shock as if caused by an earthquake felt here about 2.30 p.m. yesterday. Doors and windows of dwellings considerably shaken. Shock felt for about 50 seconds. Direction of report, N.W. to S.E.")'.

1893 April 27, Roebourne

North West Times, 29 April 1893:

'An earthquake shock of about twenty seconds duration occurred on Thursday morning a few minutes after 6 o'clock.'

West Australian, 29 April, 1893:

'A shock of earthquake was experienced here yesterday morning at a few minutes after six o'clock, lasting about twenty seconds.'

1896 April 20, Karridale

West Australian, 21 April 1896:

'The Inspector of telegraphs (Mr. W. E. Snook) last evening received the following message from the postmaster at Karridale:— "At 8.15 this evening a loud explosion was accompanied by earth tremors. The building shook very perceptibly.'

West Australian, 22 April 1896:

---Ed.).'

'A severe earth tremor, accompanied by violent explosions, was felt here about eight o'clock last night, and caused much alarm among the inhabitants. The shock seemed to travel from south to north and lasted for about fifty seconds. (The gist of this telegram appeared in our "News and Notes" column yesterday morning.

1896 June 3, Eucla

A slight earthquake shock was felt about 8 p.m. and lasted 60 seconds; the telegraph station was severely shaken.

1897 October 14, Wyndham

West Australian, 15 October 1897:

'A telegram was received at the Perth Observatory yesterday from the resident Magistrate at Wyndham stating that at about 2 o'clock that morning a shock of earthquake took place in that town. The vibrations of the earth travelled East to West and lasted about ten seconds. No rumbling was noticed.'